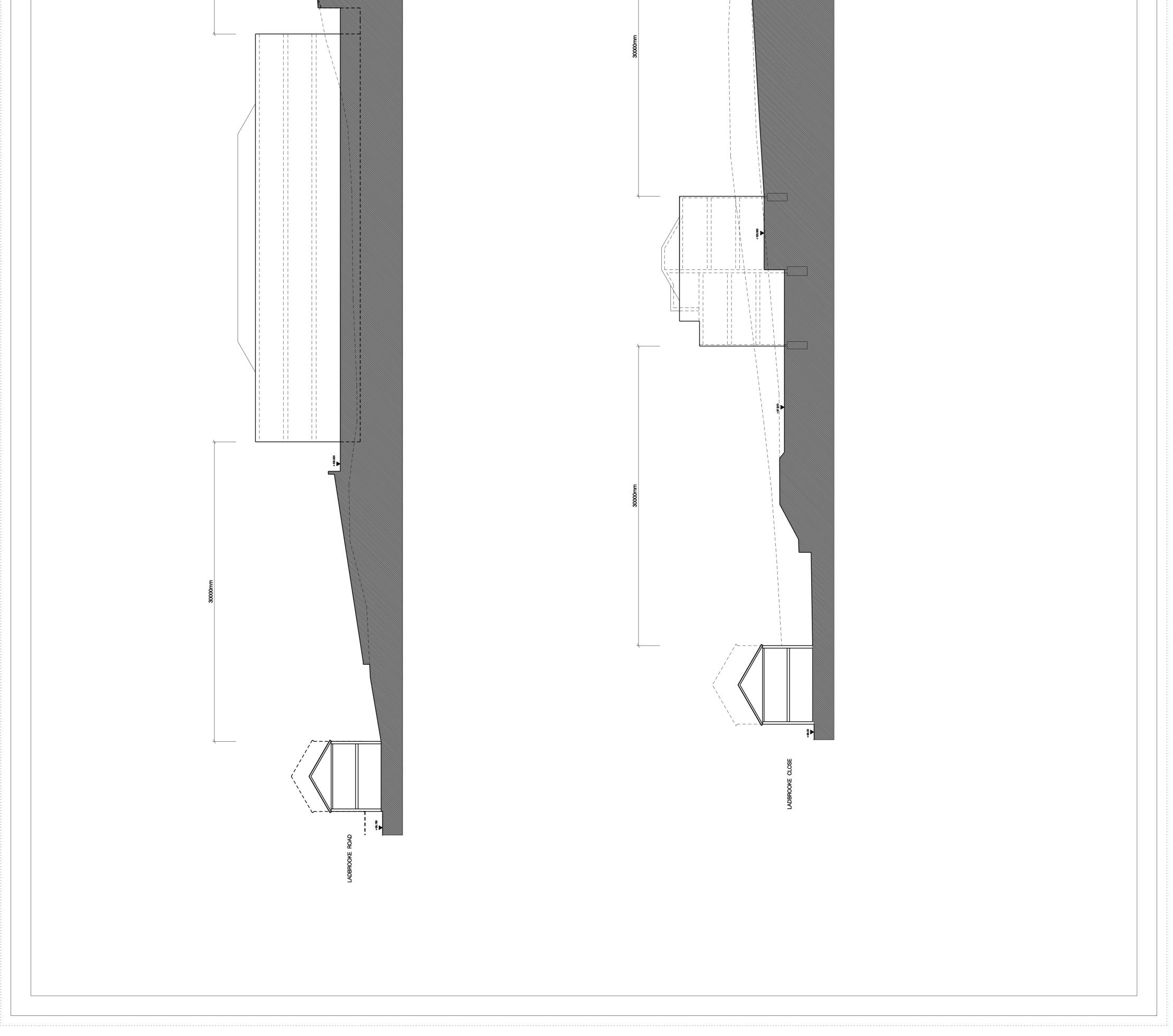
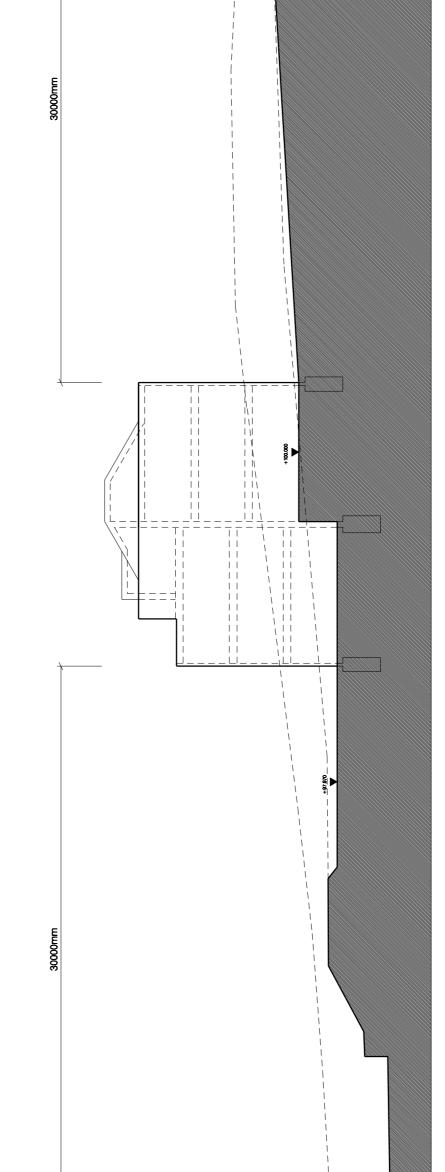
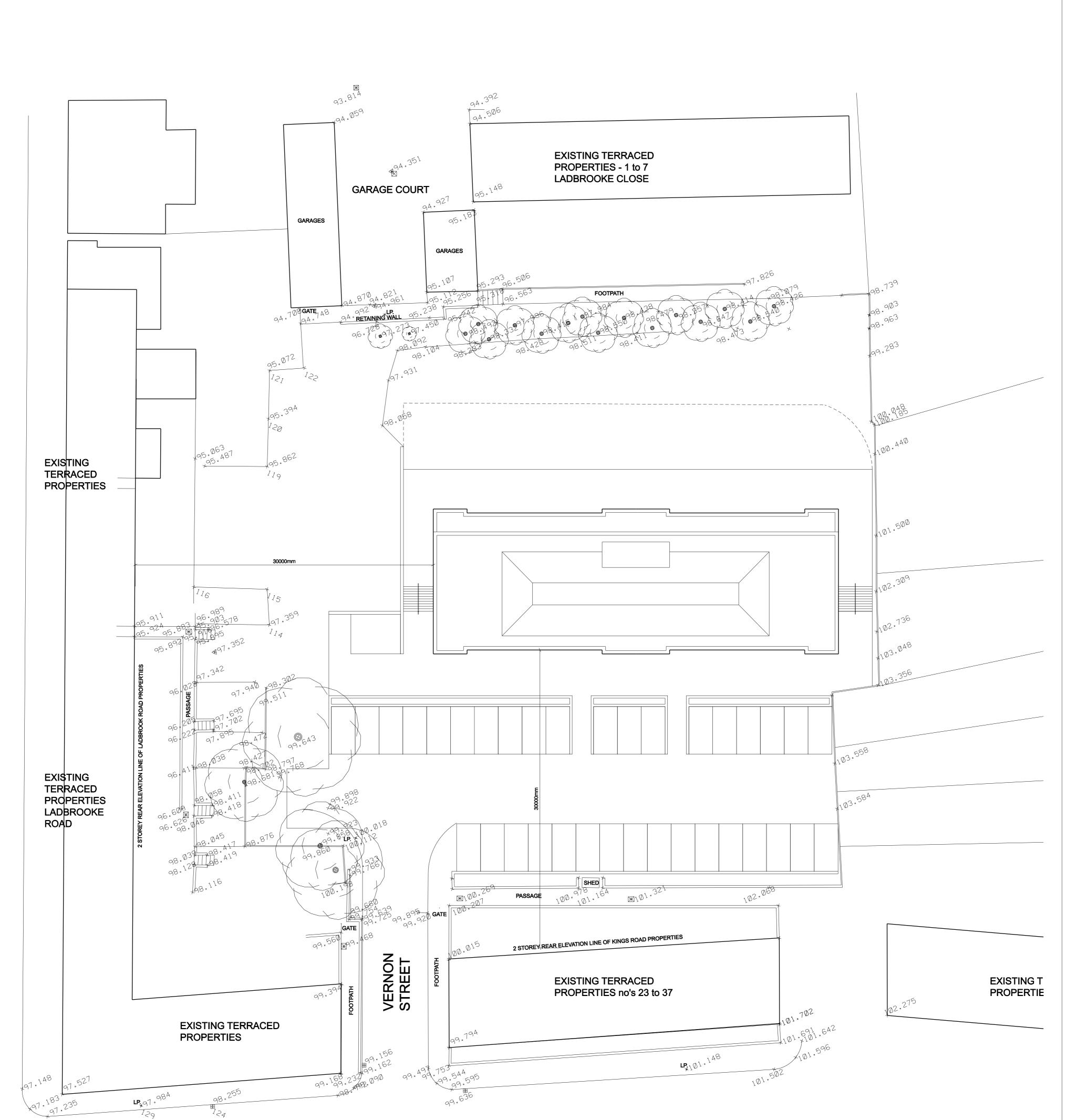


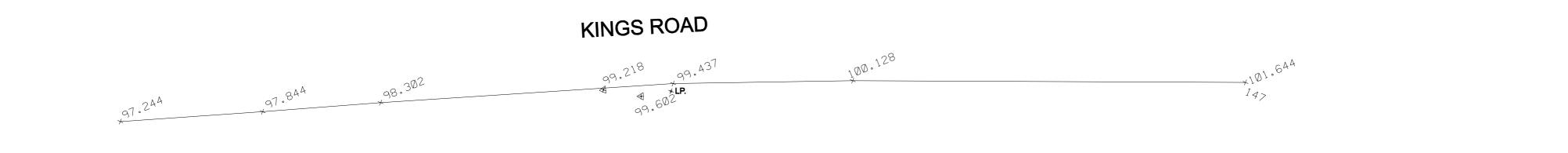
SITE LOCATION PLAN SCALE 1:1250

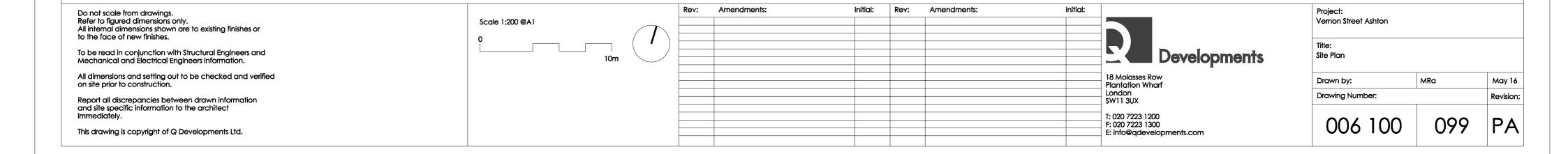
Do not scale from drawings. Refer to figure a dimension only. All dimensions constraining our to be checked and vertified provide the properties between drawn information manadatory. This drawing is copyright of Q Developments Ltd.	Net Amendments Meridinents Initial

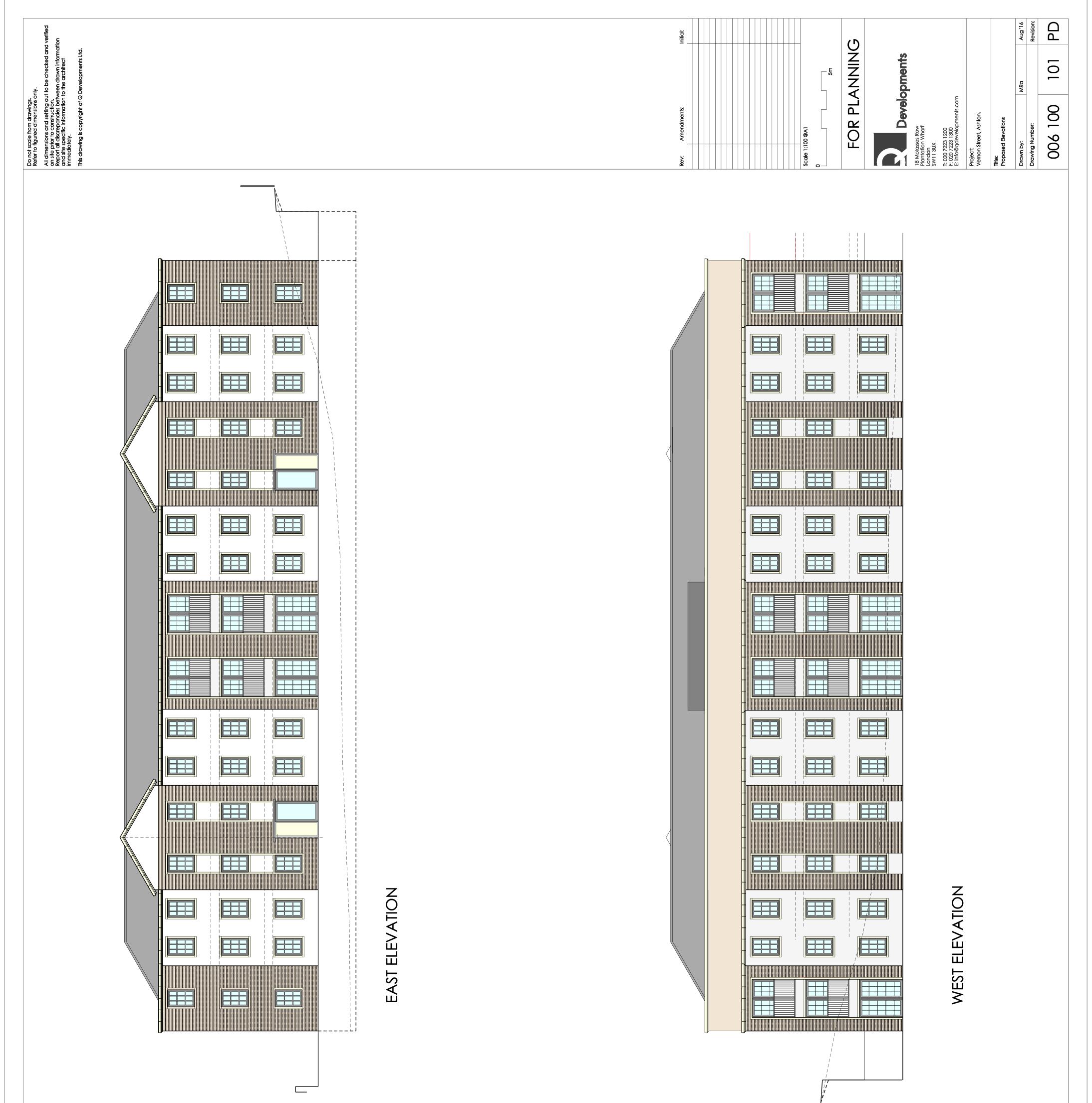














Application Number: 15/00063/FUL

Photo 1



Photo 2







Photo 4

